

CONSERVATION ENHANCEMENT ACTIVITY

CONSERVATION STEWARDSHIP PROGRAM

E391C

<u>Increase riparian forest buffer width to enhance wildlife</u> habitat

Conservation Practice 391: Riparian Forest Buffer

APPLICABLE LAND USE: Crop (Annual & Mixed); Crop (Perennial); Pasture;

Range; Associated Ag Land; Farmstead

RESOURCE CONCERN: Animals

ENHANCEMENT LIFE SPAN: 15 Years

Enhancement Description

Where an existing riparian forest buffer is located along a river, stream, pond, lake, or other waterbody, increase the diversity of native species, control invasive species, install fencing and relocate equipment operations, trails, and livestock to increase the functional width of the buffer.

<u>Criteria</u>

- Existing buffer width shall be at least 35 feet or (if applicable) the minimum State buffer-width requirement, whichever is greater. Buffer width shall be increased to 60 feet and may be extended up to 180 feet or the State-allowed maximum width.
- The management plan shall consider habitat and wildlife objectives such as habitat diversity, habitat linkages, daily and seasonal habitat ranges, limiting factors, and native plant communities.
- Establish plant communities that address aquatic, terrestrial wildlife and pollinator needs and have multiple values such as habitat enhancement and nutrient uptake.

E391C-Increase riparian forest buffer width	January 2022	Page 1
to enhance wildlife habitat		



United States Department of Agriculture

 Dominant vegetation will consist of existing, naturally regenerated, or seeded/planted trees and shrubs suited to the soil and hydrology of the site.



- Use tree and shrub species that are native and noninvasive. Substitution with improved and locally accepted cultivars or purpose-specific species is allowed. For plantings and seeding, only viable, high-quality and adapted plant materials will be used.
- Favor tree and shrub species that have multiple values such as those suited for timber, nuts, fruit, florals, browse, nesting, and aesthetics.
- Periodic removal of some forest products such as high value trees, medicinal herbs, nuts, and fruits is permitted provided the buffer area is not compromised by the loss of vegetation or harvesting disturbance.
- Necessary site preparation and planting shall be done at a time and manner to insure survival and growth of selected species.
- Harmful plant and animal pests present on the site will be controlled or eliminated as necessary to achieve and maintain the intended purpose. Pest management will be conducted in a manner that mitigates impacts to pollinators.
- Protect riparian vegetation until the desired plant community is well established.
- Livestock shall be controlled or excluded as necessary to achieve the buffer's water quality improvement purpose. If livestock is present, follow a Prescribed Grazing Plan (CPS 528) and defer grazing for a minimum of two years.
- Design the expanded buffer enhancement for an expected life of at least 15 years.
- The enhancement will comply with all applicable federal, state, and local laws and regulations, and with States' Forestry Best Management Practices for Water Quality.



Documentation and Implementation Requirements

Pa ₁	area according t	entation, prepare the o the planting plan N actice Standard Ripar nce.)	planned buffer RCS has developed	PROGRA with you. Re	fer to NRCS	
	•	entation, select plant the site and soil cond	•	• • • • • • • • • • • • • • • • • • • •	•	
Pl	anting Date					
Pl	anting Method					
De	ensity and spacing					
	regenerated or s	entation, work closely seeded/planted trees ildlife habitat objectiv	and shrubs that ar	e adapted to y		
	Sne	ecies	Vegetative or Rootstock	Size	Protection (tubes, mats, nets)	
	300	.cics	Nootstock	3120	(tubes, mais, nets)	
		ntation, conduct plan			g to dates,	
	During implementation, install and maintain erosion control measures as needed, such as, silt fencing and mulching.					
	During implementation, notify NRCS of any planned changes to allow NRCS to verify that the changes meet NRCS enhancement criteria.					
	•	tation, control harmfo , and space and in a r				

CONSERVATION

E391C-Increase riparian forest buffer width	January 2022	Page 3
to enhance wildlife habitat		

and maintain tubes and protection measures regularly.



United States Department of Agriculture

After implementation, livestock and wildlife may need be controlled or excluded to achieve the buffer's habitat enhancement purpose. If livestock are present, follow a Prescribed Grazing Plan (Code 528) and defer grazing for a minimum of two years. Wildlife may need to be controlled during establishment of vegetative treatments. Temporary and local population control

methods should be used with caution and within state and local regulations.

NRCS will:

Prior to implementation, provide and explain NRCS Conservation Practice Standard Riparian Forest Buffer (Code 391) to show how it relates to this enhancement.	
Prior to implementation, verify no plants on the Federal or state noxious weeds list included in the planting list.	are
Prior to implementation, NRCS will provide technical assistance on:	

- Site preparation and planting plan that meets NRCS Conservation Practice
 Standard Riparian Forest Buffer (Code 391) and lists the species, vegetation type, density, protection measures, and planting dates.
- Selecting planting techniques and timing appropriate for the site and soil conditions.
- Having the participant consider planting a more diverse number of species that help establish plant communities to address targeted aquatic and terrestrial wildlife and pollinator needs.
- Preparing specifications for applying this enhancement for each site using approved state implementation requirements, national technical notes, appropriate state technical notes, and narrative statements in the conservation plan, or other acceptable documentation.

During implementation, review any planned changes to ensure they meet the enhancement criteria.
During implementation, verify all erosion control needed for the site is functioning and is maintained to specifications provided to the participant.

E391C-Increase riparian forest buffer width	January 2022	Page 4
to enhance wildlife habitat		



United States Department of Agriculture

After implementation, verify the vegetation was
established, and any protections required are being
maintained according to specifications provided to
the participant.



After implementation verify livestock are controlled or excluded as necessary to achieve the buffer's water quality improvement purpose. If livestock are present, verify a Prescribed Grazing Plan (Code 528) is being followed and grazing is being deferred for a minimum of two years.

NRCS Documentation Review:

I have reviewed all required participant documentation and have determined the participant has implemented the enhancement and met all criteria and requirements.

Participant Name		Contract Number		
Total Amount Applied		Fiscal Year Comple	eted	
NRCS Technical Adequacy Signature	Date			



Riparian Forest Buffers



Definition

A riparian forest buffer is an area of predominantly trees and/or shrubs located adjacent to and up-gradient from watercourses or water bodies, such as streams, rivers, lakes, ponds, and wetlands.

Purpose(s)

- Create shade to lower water temperatures (generally resulting in higher dissolved oxygen levels) to improve habitat for aquatic organisms.
- Provide a source of detritus (litter fall) and large woody debris for aquatic and terrestrial organisms.
- Reduce excess amounts of sediment, organic material, nutrients and pesticides in surface runoff and reduce excess nutrients and other chemicals in shallow ground water flow.
- Provide a harvestable crop of timber, fiber, forage, fruit, or other crops consistent with other intended purposes.
- Provide protection against scour erosion within the floodplain.
- Restore natural riparian plant communities.
- Create wildlife habitat and establish wildlife corridors.
- To increase carbon storage in plant biomass and soils.

Where Practice Applies

On areas adjacent to permanent or intermittent streams, lakes, ponds, wetlands, and areas with ground water recharge that are capable of supporting woody vegetation.

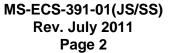
General Criteria for All Purposes

There are potentially three specific zones that are applied in a riparian forest buffer depending upon the intended purpose(s) and site conditions.

All buffers will consist of a Zone 1 that begins at the normal water line, or at the upper edge of the active streambank (if incised), or shore, and extends a minimum distance of 15 feet, measured horizontally on a line perpendicular to the watercourse or water body. Zone 1 should provide a stable area near the water's edge to facilitate nutrient buffering, provide shade to stabilize water temperatures, and contribute detritus and woody debris to the stream ecosystem. Dominant vegetation will consist of existing, naturally regenerated, or planted trees and shrubs that according to the soil survey are suited to the site and the intended purpose. A seed source adjacent to the site must be present when using natural regeneration to establish a buffer.

If planted, there shall be a minimum of two rows in Zone 1. Plantings in Zone 1 will consist of at least two native tree species suited to the seasonal variation of soil moisture and other site specific conditions within the planned buffer. To achieve the desired detritus and large woody debris, plant species from suitable hardwoods, with one or more being a suitable oak species (planting of pine species is not allowed in Zone 1).

For all riparian buffers (regardless if located in buffer Zone 1 and/or 2), a restrictive area extending a minimum average distance of 35 feet, measured horizontally on a line perpendicular to the watercourse/body will be designated along all perennial and intermittent streams, lakes, ponds, and wetlands.





General Criteria for All Purposes (cont.)

Within the entire restrictive area, certain silviculture practices are permitted. mowing, include: sub-soiling/ripping (especially when a restrictive layer exists within the seedlings' rooting zone); direct seeding, hand planting, or machine planting on the contour (Seedlings should be planted in the sub-soil trench or immediately beside if the soils have a high shrink-swell capacity.); and chemical control of competing vegetation during the first year after planting for increased survival. Herbicides should be banded (not broadcast) along the subsoil trench as a pre-emergent application (prior to bud break of the seedlings) in order to provide better control of competing vegetation and have fewer problems with phytotoxicity in seedlings. An on-site assessment of competitive species will be conducted. Selected herbicides should provide effective control on the targeted competitive species and be labeled for use on hardwoods since planting of pine species is not allowed within the restrictive area. Any use of herbicides to increase chances for survival shall not compromise the intended purpose(s) of the buffer. Practices that are **not allowed within** the restrictive area include mechanical site preparation (except as previously noted), fertilization, and aerial application or mist blowing of herbicides and insecticides.

Outside the restrictive area, any site preparation and planting methods consistent with Mississippi's Best Management Practices for Forestry may be used. Site preparation, use of fertilizers, pesticides, and other chemicals shall be sufficient for establishment and growth of selected species and done in a manner that does not compromise the intended buffer purpose(s).

Occasional removal of some tree and shrub products such as high value trees is permitted in Zone 1. For purposes of moderating water temperatures and providing detritus and large woody debris, riparian forest buffer

management must maintain a minimum of 50 percent canopy cover in Zone 1. All forest harvesting operations shall be in compliance with Mississippi's Best Management Practices for Forestry.

Additional Criteria to Reduce Excess Amounts of Sediment, Organic Material, Nutrients, and Pesticides in Surface Runoff and Reduce Excess Nutrients and Other Chemicals in Shallow Groundwater Flow

An additional strip or area of land, Zone 2, will begin at the edge and up-gradient of Zone 1 and extend a minimum distance of 20 feet. measured horizontally on a line perpendicular to the water course/body. The minimum combined width of Zones 1 and 2 will be 35 Where floodplain width allows, the minimum combined width of Zones 1 and 2 will be increased to 30 percent of the geomorphic (active) floodplain up to 150 feet. Zone 2 will consist of riparian trees and shrubs designed to provide contact time for the buffering process to occur, establish wildlife habitat, and/or improve aesthetics. A seed source adjacent to the site must be present when using natural regeneration to establish a buffer.

Plantings in Zone 2 will consist predominately native tree and shrub species that according to the soil survey are suited to the seasonal variation of soil moisture and other site specific conditions within the planned buffer. At least three or more tree species will be planted in the combined areas of Zones 1 and 2. (Native pine species maybe added within Zone 2. However, even in Zone 2, planting of pine species is not allowed within the 35-foot restrictive area.) Shrubs may be planted on the outside edge of Zone 2 so they will not be shaded out as the Use of site preparation, trees mature. planting, and other silviculture practices for establishing Zone 2 will meet the same criteria as for Zone 1.

The United States Department of Agriculture (USDA) prohibits discrimination in its programs on the basis of race, color, national origin, gender, religion, age, disability, political beliefs, sexual orientation, and marital or family status. (Not all prohibited bases apply to all programs.) Persons with disabilities who require alternative means for communication of program information (Braille, large print, audiotape, etc.) should contact USDA's TARGET Center at 202-720-2600 (voice and TDD).

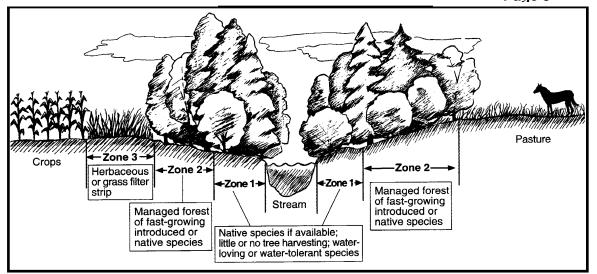


Figure 1. A riparian forest buffer includes Zone 1, the area closest to the waterbody or course, and Zone 2, the area adjacent to and up gradient of Zone 1. Trees and shrubs in Zone 1 provide important wildlife habitat, litter fall for aquatic organisms, and shading to lower water temperature. This zone helps stabilize streambanks and shorelines. Trees and shrubs in Zone 2 (along with Zone 1) intercept sediment, nutrients, pesticides, and other pollutants in surface and subsurface water flows. Zone 2 can be managed to provide timber, wood fiber, and horticultural products. A third zone, Zone 3, is established if periodic and excessive water flows, erosion, and sediment from upslope fields or tracts are anticipated. Zone 3 is generally of herbaceous plants or grass and a diversion or terrace, if needed. This zone provides a "first defense" to assure proper functioning of Zones 1 and 2.

Additional Criteria to Reduce Excess Amounts of Sediment, ... (cont.)

Removal of tree and shrub products such as timber, fiber, nuts, fruit and forbs is permitted and encouraged on a periodic and regular basis in Zone 2 provided the intended purpose is not compromised by loss harvesting vegetation or ΑII forest disturbance. harvesting operations shall be in compliance with Mississippi's Best Management Practices for Forestry.

A Zone 3 shall be added up-gradient of Zone 2, if periodic and excessive water flows, erosion, and sediment from upslope fields or tracts are anticipated. Zone 3 is generally 20 feet wide and consists of permanent grass and/or herbaceous plants and a diversion or terrace, if needed. This zone provides a "first defense" to assure proper functioning of Zones 1 and 2. (Figure 1 illustrates examples of Zones 1, 2 and 3 for water courses and water bodies.) Zone 3 is required to convert concentrated flow erosion to sheet flow or subsurface flow to control excessive sheet and rill erosion or mass soil movement prior to

establishment of the riparian forest buffer. If concentrated flow erosion within the buffer is caused by soil disturbing practices during establishment, the area will be adequately treated, including providing any necessary stable outlets. Stiff stemmed grasses or forbs may be established in Zone 3 to accelerate sediment deposition.

Riparian forest buffers are normally established concurrently with other practices (such as diversion, and/or critical area planting) as part of a conservation management system. Use of this practice without other nutrient, pesticide, sediment, and erosion control practices can result in adverse impacts on buffer vegetation and hydraulics.

Livestock shall be controlled or excluded as necessary to achieve and maintain the intended purpose.

Design Considerations

The location, layout, width, length and species of plants in the riparian forest buffer will be designed to accomplish the intended purpose(s) and function.

The United States Department of Agriculture (USDA) prohibits discrimination in its programs on the basis of race, color, national origin, gender, religion, age, disability, political beliefs, sexual orientation, and marital or family status. (Not all prohibited bases apply to all programs.) Persons with disabilities who require alternative means for communication of program information (Braille, large print, audiotape, etc.) should contact USDA's TARGET Center at 202-720-2600 (voice and TDD).



Table 1. Recommended Combined Widths for Zones 1 and 2 for Riparian Forest Buffers

Buffer Purpose	Minimum	Optimum
Create shade to lower water temperatures	35 feet	35 feet
Provide source of detritus and woody debris	35 feet	50 feet
Reduce excess amounts of sediment, organic matter, nutrients and pesticides in surface runoff and reduce excess nutrients and other chemicals in shallow ground water flow	35 feet	150 feet
Provide a harvestable crop of timber, fiber, forage, fruit, or other crops consistent with other intended purposes	35 feet	300 feet
Provide protection against scour erosion within the floodplain (Perennial streams and rivers)	35 feet	200 feet
Restore natural riparian plant communities	35 feet	150 feet
To increase carbon storage in plant biomass and soils	35 feet	300 feet
Create general wildlife habitat and establish wildlife corridors	35 feet	150 feet
Create specific wildlife habitat:		
Upland small game	35 feet	75 feet
Aquatic species	35 feet	150 feet
Reptiles & amphibians	35 feet	150 feet
Non-game birds and mammals	35 feet	150 feet
Big game	35 feet	200 feet
Waterfowl (cavity-nesting)	35 feet	300 feet
Raptors, Bald Eagles, Sandhill Crane, Herons	300 feet	600 feet

Design Considerations (cont.)

Alternatives can vary from simple, when creating areas where water quality is the landowner's primary objective, to complex when designing and managing riparian forest buffers for specific wildlife species. The habitat contribution of a riparian forest buffer is determined by the width of the buffer, the vegetation selected, and the maintenance/management techniques Ideally the trees, shrubs, and selected. herbaceous plants used in a riparian forest buffer should mimic those that occurred naturally on the site, but a number of alternatives are available to meet the landowner's objectives. Although Zone 3 is not always required in a riparian forest buffer, it should be included in all designs with a wildlife objective. The addition of this filter strip, composed of grasses, legumes, and forbs, adds vegetation complexity and a transition zone to the buffer.

Recommended Widths

Buffer width = Zone 1 + Zone 2 + Zone 3 (when applicable). Wide widths are preferred. They are more effective for the listed purposes and more feasible to manage. Additional width is important when designing a riparian forest buffer Wider riparian corridors for wildlife. provide nesting habitat for a greater variety of migratory songbirds and are more attractive to larger animals such as the white-tailed deer and wild turkey. See Table 1 for recommended widths by purposes for riparian forest buffers. Narrower widths within this job sheet recognize the value of streamside land for farming and limited bottomland acreage in many locations. Maximum widths may be limited by USDA policy on lands enrolled in conservation costshare programs.

The United States Department of Agriculture (USDA) prohibits discrimination in its programs on the basis of race, color, national origin, gender, religion, age, disability, political beliefs, sexual orientation, and marital or family status. (Not all prohibited bases apply to all programs.) Persons with disabilities who require alternative means for communication of program information (Braille, large print, audiotape, etc.) should contact USDA's TARGET Center at 202-720-2600 (voice and TDD).



MS-ECS-391-01(JS/SS) Rev. July 2011 Page 5

Design Considerations (cont.)

Vegetation Selection

For existing or naturally regenerated buffers, allow the buffer to grow up in native plants, if suitable species for targeted purposes are available in the seed bank or adjacent areas.

Favor tree and shrub species that are native, non-invasive and have multiple values such as those suited for timber, biomass, nuts, fruit, browse, nesting, aesthetics and tolerance to locally used herbicides. See Table 2 for approved species list.

Table 2. SUGGESTED PLANT LIST (Not limited to)

(Not illilited to)					
GRASSES:	SHRUBS/FORBS:				
Switch grass	Partridge Pea				
Bluestem spp.	Ragweed				
Weeping love grass	American Plum				
Bahia grass	Wild Plum				
Dallisgrass	Crab Apple				
Legumes (with grasses):	Native Holly spp.				
White Clover	Hawthorn spp.				
Red Clover	Vaccinium spp.				
Crimson Clover	Viburnum spp.				
TREE					
Basswood	Yellow Poplar				
Black Cherry	Oak species:				
Blackgum	Cherrybark				
Black Walnut	Chinkapin				
Chinese Chestnut	Northern Red				
Cottonwood	Nuttall				
Cypress	Overcup				
Dogwood	Pin				
Green Ash	Sawtooth				
Hickory	Scarlet				
Native Pecan*	Shumard				
Persimmon	Southern Red				
Pine (only in Zone 2)	Swamp White				
Sugarberry	Swamp Chestnut				
Sweetgum	Water				
Sycamore	White				
White Ash	Willow				

*No commercial varieties of pecans planted in an orchard fashion are allowed under CRP.

Avoid use of species identified in the USDA, Forest Service Technical Report SRS-62 on invasive plants of southern forests.

Species diversity should be considered to avoid loss of function due to species-specific pests.

Additional Wildlife Considerations

To provide habitat and corridors for wildlife, plan to connect a buffer with existing perennial vegetation, such as old fields, old fence rows, forested areas, or hedgerows. Manage the buffer to favor food, shelter and nesting cover that would satisfy the habitat requirements of the indicator or target wildlife species. Consult with a Wildlife Biologist.

Additional General Considerations

The severity of bank erosion and its influence on existing or potential riparian trees and shrubs should be assessed. Watershed-level treatment or bank stability activities may be needed before establishing a riparian forest buffer.

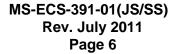
When livestock are to be excluded, stream crossings and livestock watering facilities shall be located and designed to minimize impact on buffer vegetation and shall be fenced.

Harmful pests present on the site will be controlled or eliminated as necessary to achieve and maintain the intended purpose. Tree and shrub species which may be alternate hosts to undesirable pests or that may be considered noxious or undesirable should be avoided. Allelopathic impacts of plants should be considered.

For optimal carbon storage, select plant species that are adapted to the site to assure strong health and vigor and plant the full stocking rate for the site.

Consider the positive and negative impacts beaver, muskrat, deer, rabbits and other local species may have on the successful management of the riparian and stream system.

The United States Department of Agriculture (USDA) prohibits discrimination in its programs on the basis of race, color, national origin, gender, religion, age, disability, political beliefs, sexual orientation, and marital or family status. (Not all prohibited bases apply to all programs.) Persons with disabilities who require alternative means for communication of program information (Braille, large print, audiotape, etc.) should contact USDA's TARGET Center at 202-720-2600 (voice and TDD).





Additional General Considerations (cont.)

Consider the type of human use (rural, suburban, urban) and the aesthetic, social and safety aspects of the area to determine the vegetation selection, arrangement and management.

Before applying chemicals for any purpose(s), read and follow all label directions for the selected chemicals.

Comply with applicable federal, state and local laws and regulations during the installation, operation (including harvesting activities) and maintenance of this practice.

Operation and Maintenance

The following actions shall be carried out to insure that this practice functions as intended throughout its expected life:

- The riparian forest buffer will be inspected periodically, and protected from livestock damage and destructive fire. Inspect after heavy storms. Check for areas where water is concentrating.
- As applicable, adequate erosion control shall be maintained within the buffer and in the up-gradient area immediately adjacent to Zone 2 to maintain buffer function.
- Buffer with trees to be established through natural regeneration should be inspected periodically until establishment of desired species and stocking is ensured.
- Replacement of dead trees or shrubs and control of undesirable vegetative competition will be continued until the buffer is, or progresses to, a fully functional condition.
- Excess use of fertilizers, pesticides, or other chemicals, and vehicular traffic or excessive animal traffic must be avoided.
- In Zone 1 vegetation, undergrowth, forest floor, duff layer, and leaf litter

shall remain undisturbed except for removal of trees that represent a hazard to streambank stability and individual trees of high economic value.

- Logging and other overland equipment shall be excluded from Zone 1, except for stream crossings and stabilization work. For unstable areas, streambank protection measures will be planned and conducted as needed in accordance with the standard for Streambank and Shoreline Protection (Code Felling and skidding of trees shall be directed away from the watercourse or water body. Skidding will be done in a manner to prevent creation ephemeral channels perpendicular to the stream.
- In Zone 1 after establishment, dead trees should be left to eventually recruit large woody material into the water body and to provide food and shelter for birds and mammals.
- As the buffer matures, periodic harvesting (forest stand improvement) of some of the trees becomes an important activity for maintaining plant health and buffer function. Harvesting should be planned for Zone 2 in a manner that maintains the intended purpose of the buffer. Any removals of tree and shrub products from Zone 2 shall be conducted in compliance with Mississippi's Best Management Practices for Forestry.
- For all riparian forest buffers, the area (regardless if located in buffer Zone 1 and/or 2) extending a minimum average distance of 35 feet, measured horizontally on a line perpendicular to the watercourse/body will be designated as a restrictive area. Activities conducted within these restrictive areas will meet the following guidelines.

The United States Department of Agriculture (USDA) prohibits discrimination in its programs on the basis of race, color, national origin, gender, religion, age, disability, political beliefs, sexual orientation, and marital or family status. (Not all prohibited bases apply to all programs.) Persons with disabilities who require alternative means for communication of program information (Braille, large print, audiotape, etc.) should contact USDA's TARGET Center at 202-720-2600 (voice and TDD).



MS-ECS-391-01(JS/SS) Rev. July 2011 Page 7

Operation and Maintenance (cont.) Activities Allowed In the 35-Foot Restrictive Area:

- Partial Harvest For purposes of moderating water temperatures and providing detritus and large woody debris, a minimum of 50 percent canopy cover must be maintained.
- Individual stem treatment with herbicides to control undesired invasive species and release desirable regeneration.
- For regeneration purposes, use of site preparation, planting, and other silviculture practices will meet the same criteria for establishment in Zones 1 and 2 as described on page 2 of this job sheet.

Activities Not Allowed In the 35-Foot Restrictive Area:

- Roads (except perpendicular stream crossings). Minimize the number of stream or drain crossing points. Cross streams and drains only at a right angle. Never use a stream or drain channel as a skid trail or road.
- Excessive rutting. Avoid rutting through streams or drains.
- Log decks or landings
- Blocking the flow of water through a stream or drain channel.

- Damage streambank. to Harvest of any stems on the edge of a stream channel should be accomplished in such а manner as to minimize impact the to stream bank.
- o Prescribed burning.
- Mechanical site preparation, except as noted on page 2 of this job sheet.
- Fertilization and aerial application or mist blowing of herbicides and insecticides.
- Additional operation and maintenance requirements shall be developed on a site-specific basis to assure performance of the practice as intended.

Specifications

Site-specific requirements are listed on the specifications sheet. Additional provisions maybe entered on a job sketch sheet. Specifications are prepared in accordance with this job sheet and the Mississippi NRCS Field Office Technical Guide, Practice Standard Code 391 - Riparian Forest Buffer.

USDA program policies and procedures may restrict or supercede information in this job sheet. Therefore, check with the appropriate agency for guidelines pertaining to lands under USDA programs.

The United States Department of Agriculture (USDA) prohibits discrimination in its programs on the basis of race, color, national origin, gender, religion, age, disability, political beliefs, sexual orientation, and marital or family status. (Not all prohibited bases apply to all programs.) Persons with disabilities who require alternative means for communication of program information (Braille, large print, audiotape, etc.) should contact USDA's TARGET Center at 202-720-2600 (voice and TDD).



Riparian Forest Buffer - Specifications Sheet

MS-ECS-391-01(JS/SS) Rev. July 2011 Page 8

Landowner Field Number					
Purpose (check all that apply)					
☐ Intercept sediment, nutrients, pesticides, other contamination	nants				
☐ Create shade to lower water temperature	☐ Other (specify):				
☐ Provide source of detritus and woody debris					
Location and Layout					
Water body/course type and name, other:					
Minimum buffer zone widths (ft.) - specify left and right of stream (facing upstream) for a two-side buffer; use left only for water bodies, such as lakes and ponds; include herbaceous species on Zone 3 notes or refer to other job sheets:					
Zone 1 Zone 2	Zone 3				
Left: Right: Left:	Right: Left: Right:				
Notes: Notes:	Notes:				
Buffer zone length (ft): Buffer zone area (ac):					
Additional location and layout requirements:					

Woody Plant Materials Information						
Species/cultivars:	Plants/acre:	Kind of stock ¹ :	Planting dates:	Average Spacing ² :		
Zone #1						
1						
2						
3						
4						
Zone #2						
1						
2						
3						
4						

Temporary Storage Instructions

Ex.: Planting stock that is dormant may be stored temporarily in a cooler or protected area. For stock that is expected to begin growth before planting, dig a V-shaped trench (heeling-in bed) sufficiently deep and bury seedlings so that all roots are covered by soil. Pack the soil firmly and water thoroughly.

Site Preparation

Ex.: Remove debris and control competing vegetation to allow enough spots or sites for planting and planting equipment. Additional requirements:

Planting Method(s)

Ex.: For container and bareroot stock, plant stock to a depth even with the root collar in holes deep and wide enough to fully extend the roots. Pack the soil firmly around each plant. Cuttings are inserted in moist soil with at least 2 to 3 buds showing above ground. Additional requirements:

Buffer Maintenance

Ex.: The buffer must be inspected periodically and protected from damage so proper function is maintained. Replace dead or dying tree and shrub stock and continue control of competing vegetation to allow proper establishment. Periodic harvesting of trees and shrubs in Zones 1 and 2 may be necessary to maintain the health and vigor of mature stands. Additional requirements:

¹<u>BA</u>reroot, <u>CO</u>ntainer, <u>CU</u>tting; include size, caliper, height, and age as applicable. ²Average spacing between plants to achieve plants/acre.