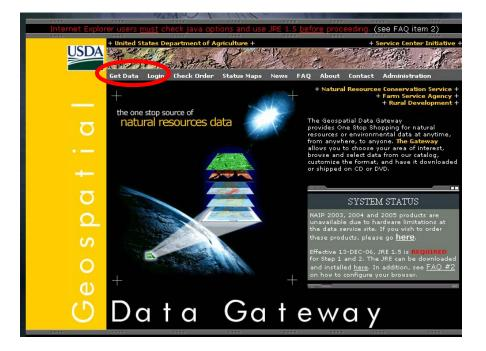
Quick Guide for Navigating Geospatial Data Gateway and Downloading Digital Data

Geospatial Data Gateway link: http://datagateway.nrcs.usda.gov/

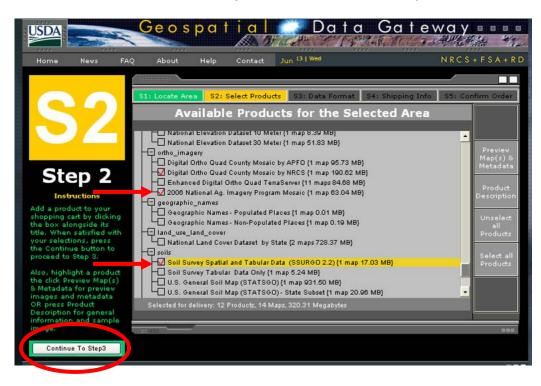
1) Click on Get Data. (USDA employees can Login with their E-Authentication username and password – recommended to get complete access to data.)



2) Click on Quick County or desired application, choose county/state, and click Continue.



3) A list of available products will appear in the window. Click the box to the left of each product name to select the desired products. Continue to Step 3.



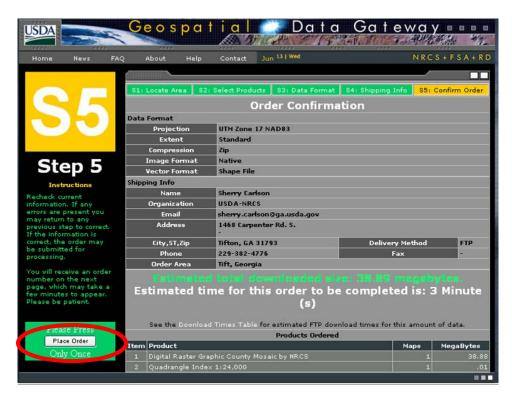
4) Choose the appropriate projection, extent, and file format for your data selection. Continue to Step 4.



5) Select the delivery method (download or CD), fill in the Shipping Information for the order (checking the Save Values box allows your computer to remember the information for next time), and Continue to Step 5.

Home News FAC	2 About Help	Contact Jun 13 Wed NRCS + FSA	
S4			
	S1: Locate Area S2: S	Select Products S3: Data Format S4: Shipping Info S5: Confirm Or	
	Shipping Information for the Current Order		
		Delivery Method	
		♥ FTP Download ● CDROM ○ D¥D	
Step 4 Instructions Instruction		Delivery Information (* means required)	
	* First Name	Sherry	
	* Last Name	Carlson	
	* Email	sherry.carlson@ga.usda.gov	
	* Confirm Email	sherry.carlson@ga.usda.gov	
	Organization/TSP ID	USDA-NRCS	
	* Address	1468 Carpenter Rd. S.	
	Address		
Options Save Values Privacy Statement	* City	Tifton	
	* State	GA * zip 31793	
	* Phone	229-382-4776 Fax	

6) Check your order and shipping information. You can also view the order size and estimated download time for your order. Place Order.



7) Once the order is placed, you will get confirmation. The right-hand panel will give you an estimated time of notification. You will receive an email from the Data Gateway with a download link for each product in your order. Click on the link and browse to save the data in the desired location. Data is downloaded as a zipped file and must be extracted using WinZip before the data can be accessed in GIS.



This guide was created by USDA-NRCS to assist Geospatial Data Gateway users. For further assistance, use the "Help" or "Contact Us" link or contact your local NRCS field office.



"The U.S. Department of Agriculture (USDA) prohibits discrimination in all its programs and activities on the basis of race, color, national origin, age, disability, and where applicable, sex, marital status, familial status, parental status, religion, sexual orientation, genetic information, political beliefs, reprisal, or because all or a part of an individual's income is derived from any public assistance program. (Not all prohibited bases apply to all programs.) Persons with disabilities who require alternative means for communication of program information (Braille, large print, audiotape, etc.) should contact USDA's TARGET Center at (202) 720-2600 (voice and TDD). To file a complaint of discrimination write to USDA, Director, Office of Civil Rights, 1400 Independence Avenue, S.W., Washington, D.C. 20250-9410 or call (800) 795-3272 (voice) or (202) 720-6382 (TDD). USDA is an equal opportunity provider and employer."